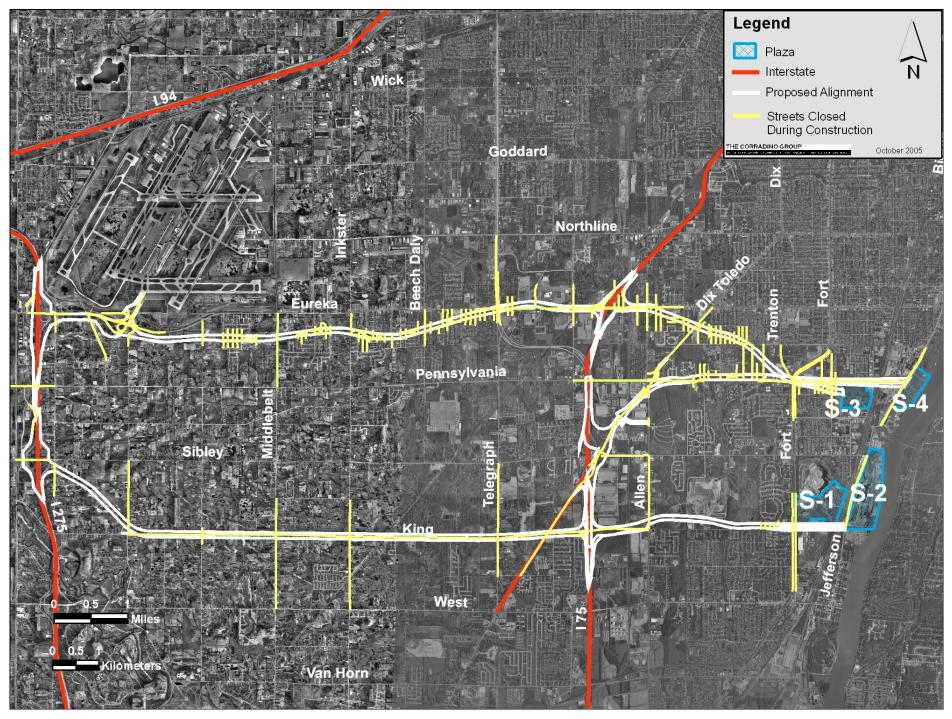
3.1.6 Maintain Air Quality

No graphics were developed for this evaluation factor

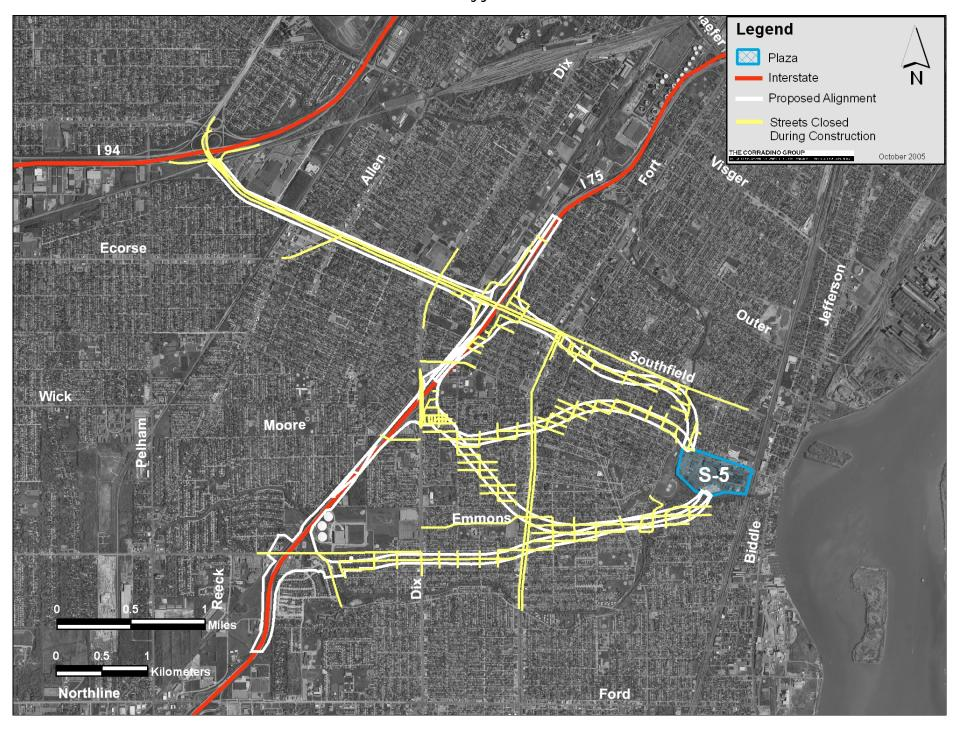
3.1.7 Assess How the Project Can Be Built (Constructability)

Streets Crossed/Closed During Construction

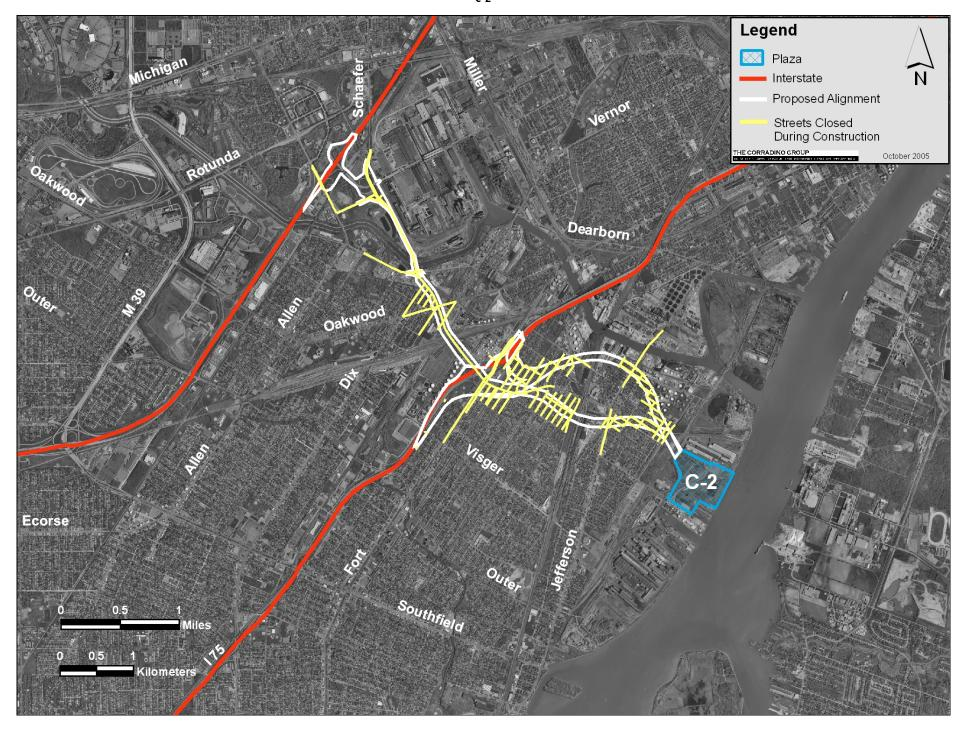
Streets Crossed/Closed During Construction S-1 through S-4



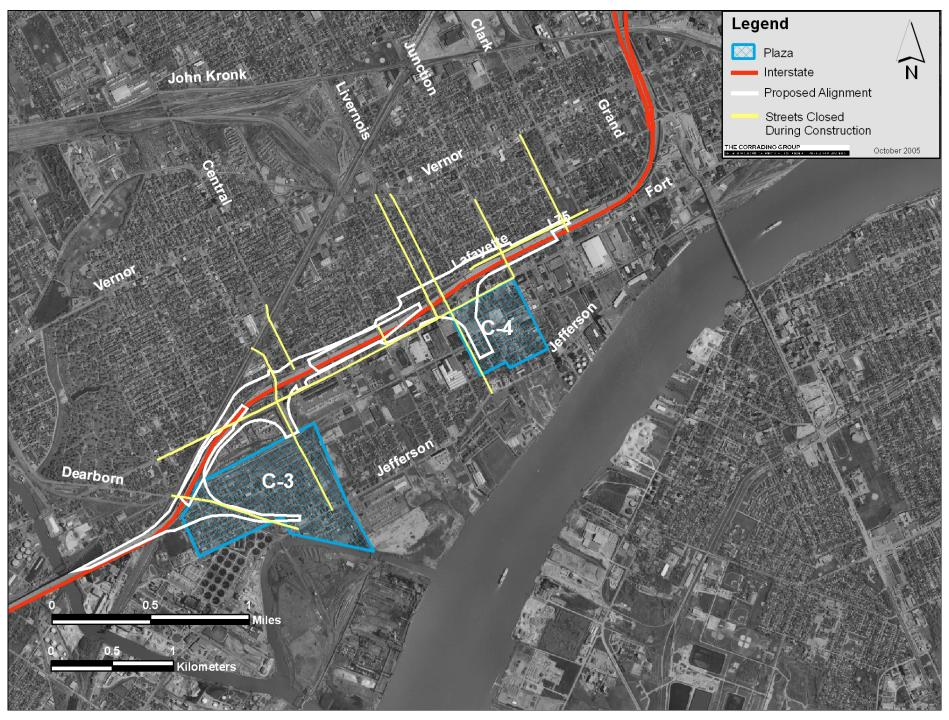
Streets Crossed/Closed During Construction S-5



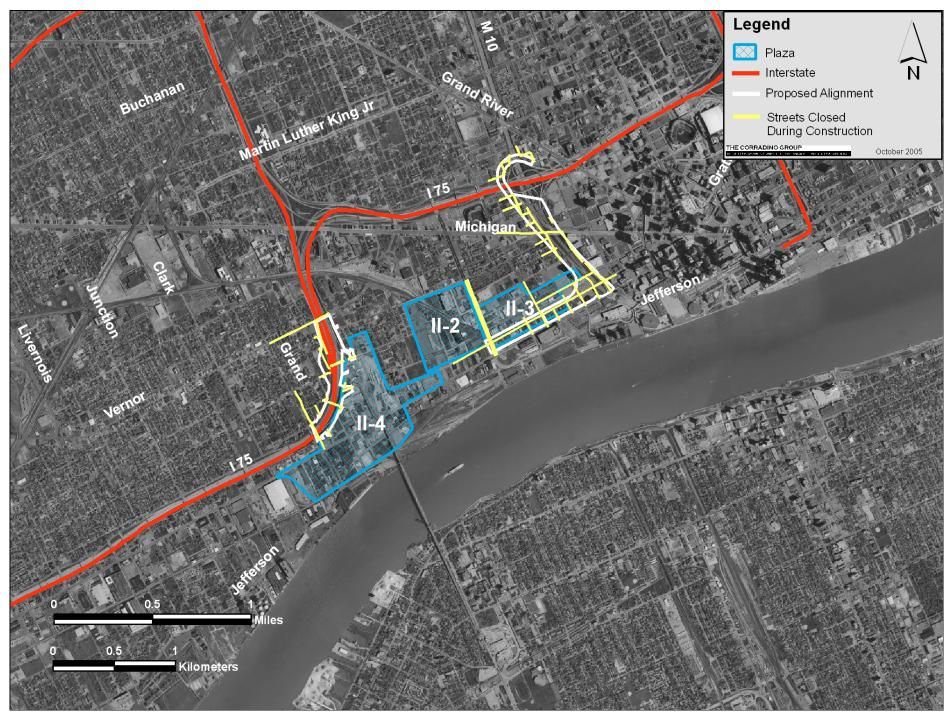
Streets Crossed/Closed During Construction C-2



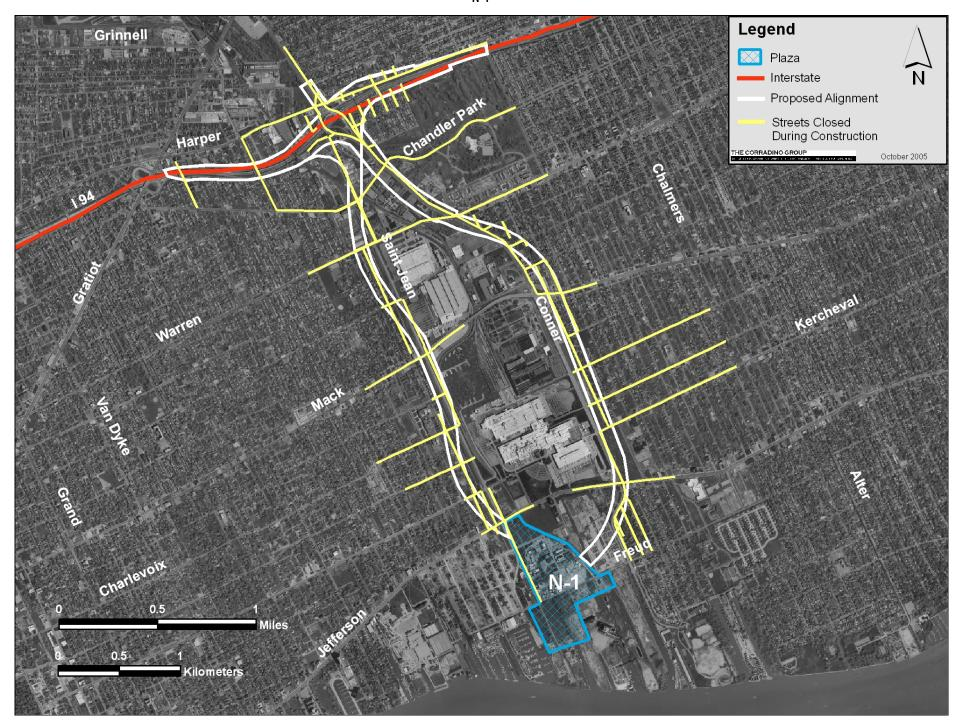
Streets Crossed/Closed During Construction C-3 and C-4



Streets Crossed/Closed During Construction II-2 through II-4

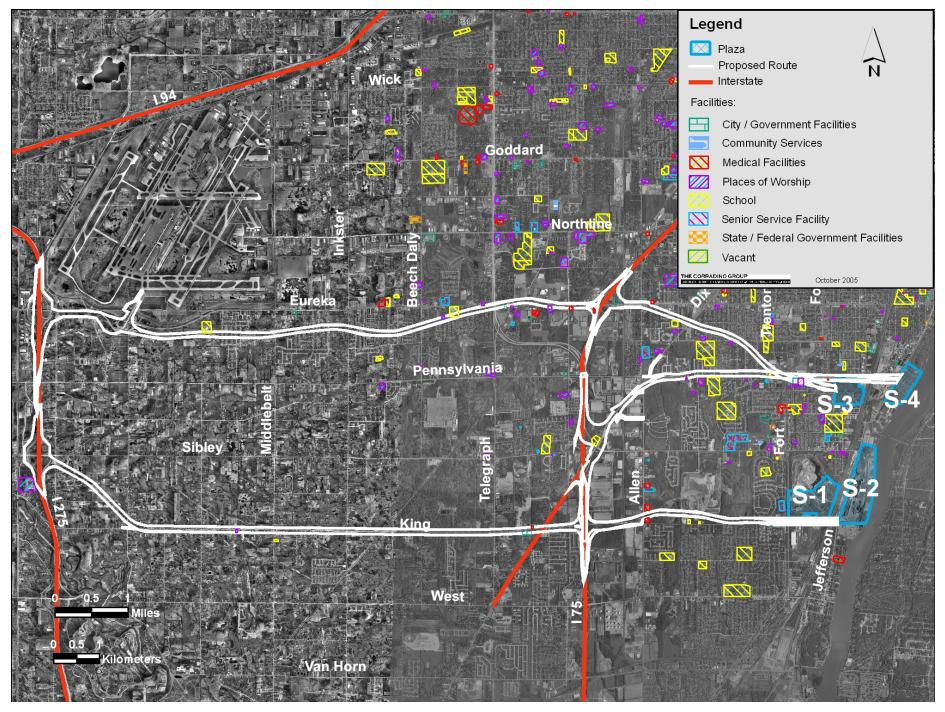


Streets Crossed/Closed During Construction N-1

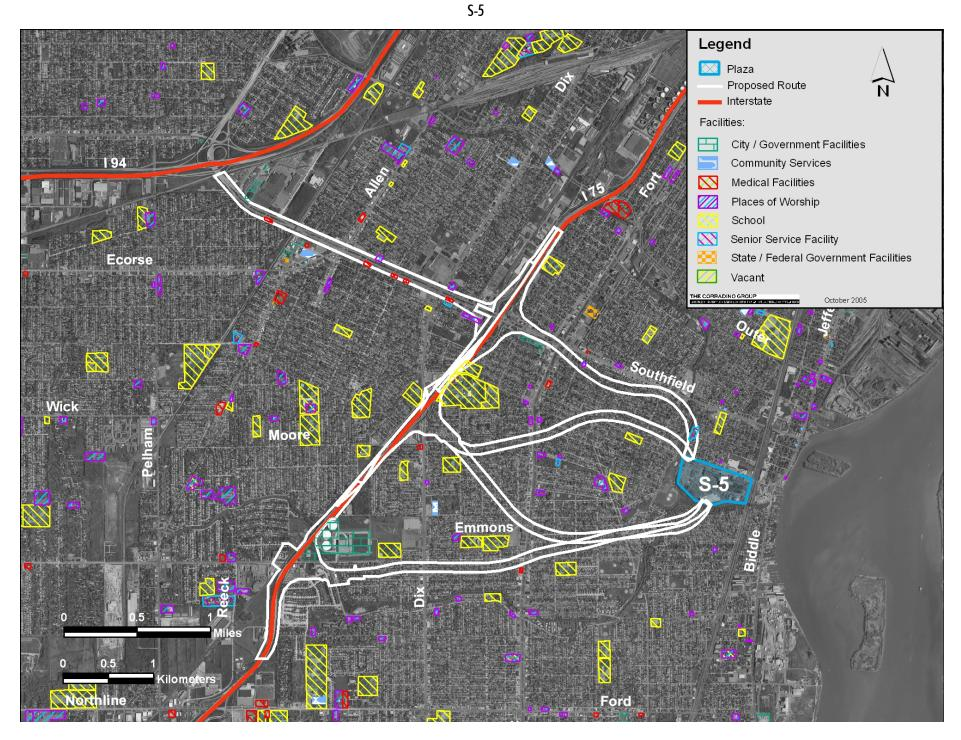


Schools and Public Use Facilities Affected by Construction

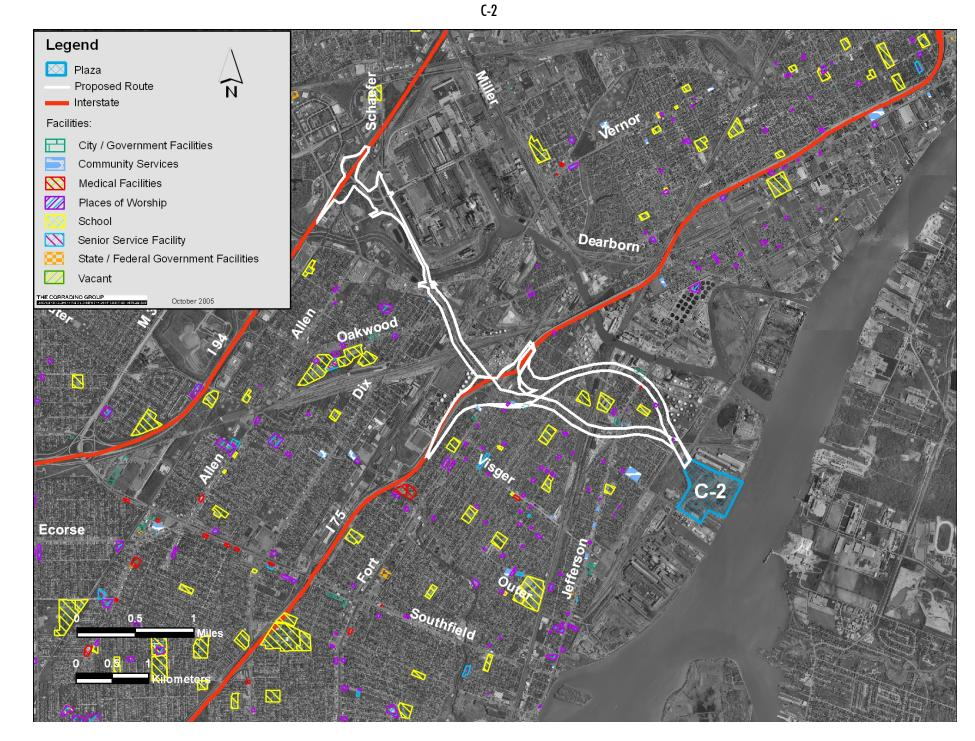
Schools and Public Use Facilities Affected by Construction S-1 through S-4



Schools and Public Use Facilities Affected by Construction



Schools and Public Use Facilities Affected by Construction



Schools and Public Use Facilities Affected by Construction C-3 and C-4



Schools and Public Use Facilities Affected by Construction II-2 through II-4

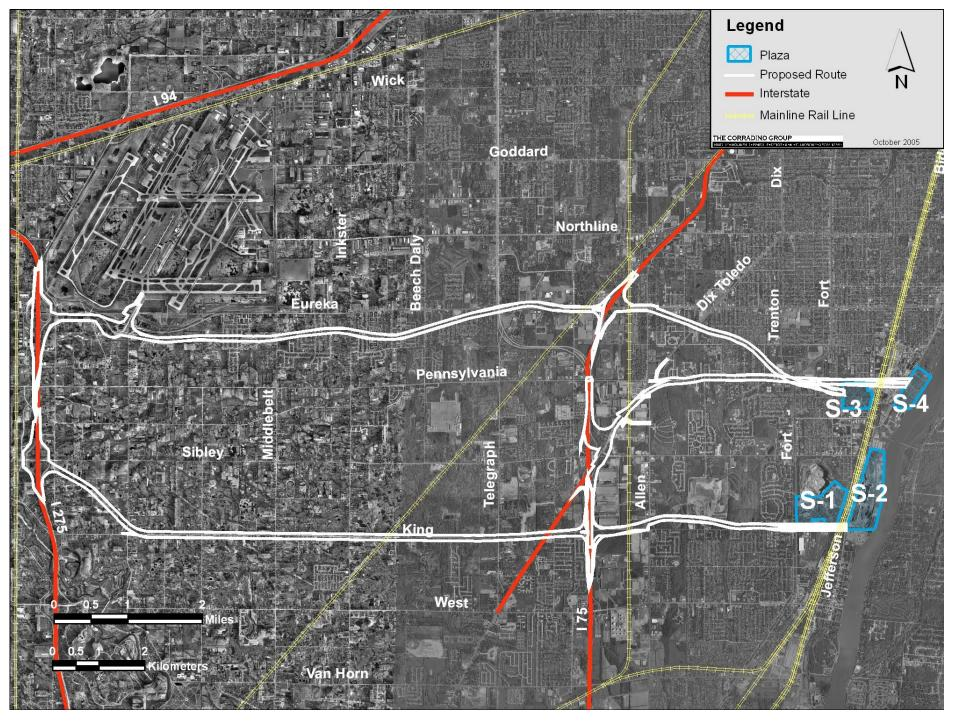


Schools and Public Use Facilities Affected by Construction N-1

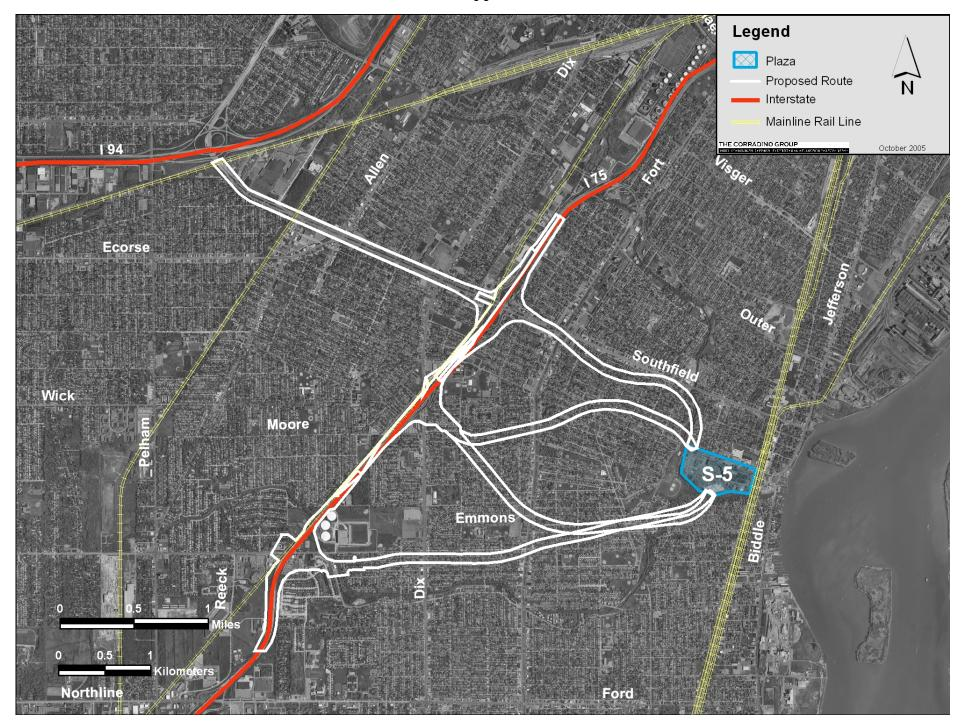


Existing Railroads

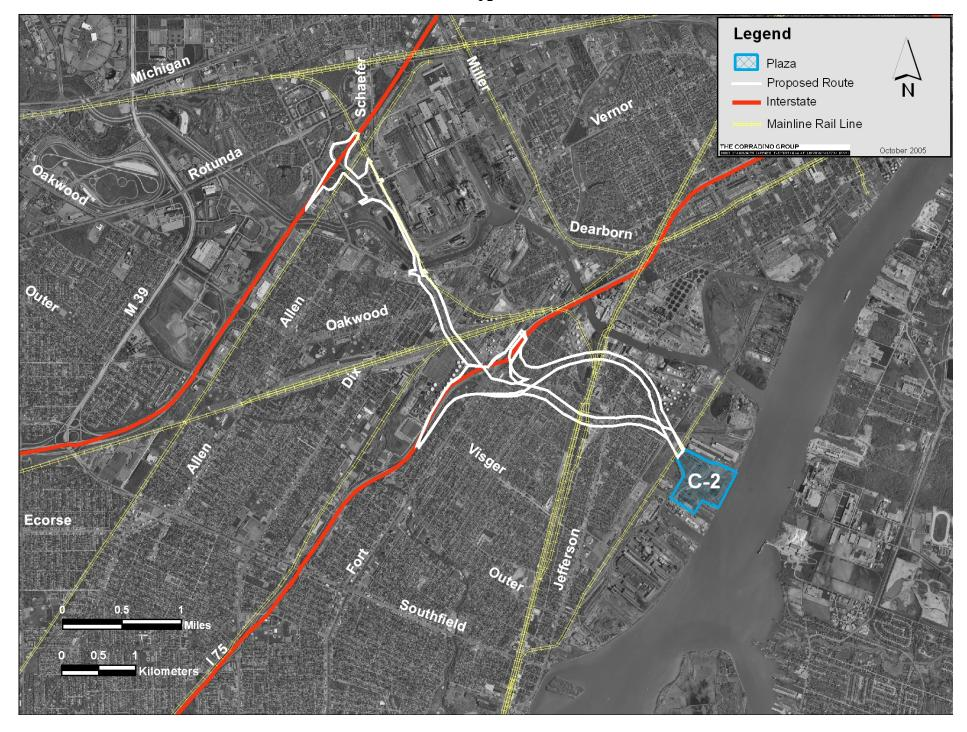
Existing Railroads Crossed S-1 through S-4



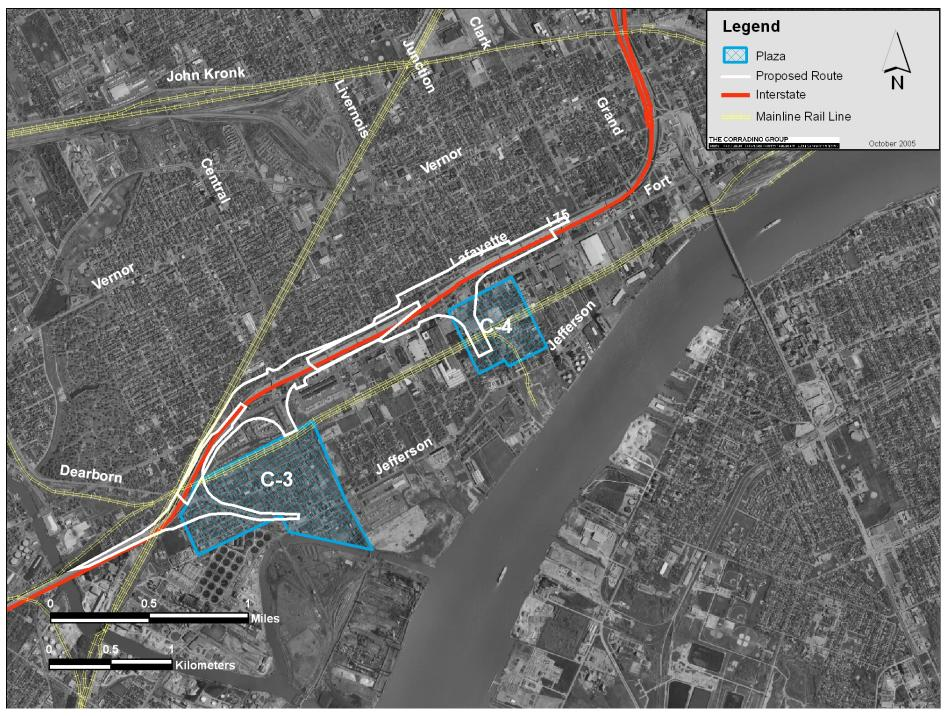
Existing Railroads Crossed S-5



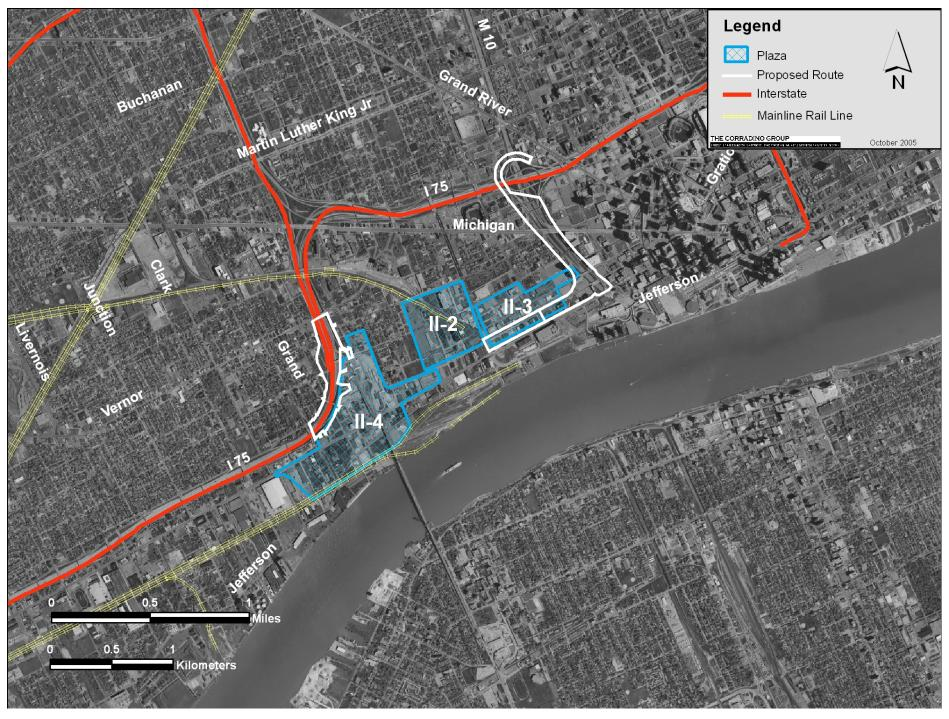
Existing Railroads Crossed C-2



Existing Railroads Crossed C-3 and C-4



Existing Railroads Crossed 11-2 through 11-4



Existing Railroads Crossed N-1

